

Mayor Keisha Lance Bottoms

Building Green: An Urban Approach to Green Infrastructure

1/18/2018

SESWA Webinar

Presented by: Cory Rayburn



Kishia L. Powell, Commissioner Department of Watershed Management

Presentation Outline

Overview of Atlanta's Green Infrastructure Program

- What is Green Infrastructure?
- Why Green Infrastructure in Atlanta?
- What are the standards?

First five years of implementation

- Single Family and Small Commercial Design manuals
- Green Infrastructure Task Force

Addressing Neighborhood Flooding

- Historic 4th Ward economic and social benefits
- Southeast Atlanta Green Infrastructure Initiative combined sewer capacity relief
- Upper Proctor Creek Capacity Relief: Rodney Cook, Sr. Park in Historic Vine City
- Boone Blvd Green St



Background

City's Department of Watershed Management

• Serves 1.2 million (450,000 night)

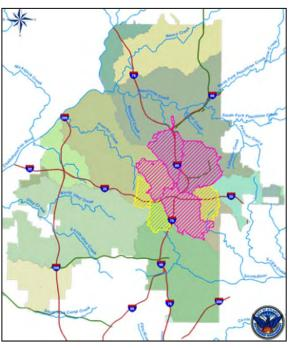
Consent Decree

- CSO completed 2008
- SSO extension granted 2027

2nd Highest W&S rates in the country Stormwater Utility Fee

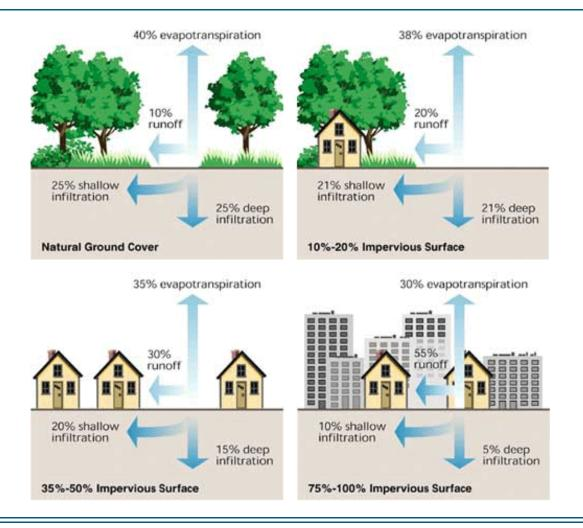
- Adopted in 1999
- Overturned \$7 million refunded







How Urbanization Causes Flooding





Problems of Urban Watersheds

'Flashy' stream hydrology causes in stream erosion and low base flow





What is Green Infrastructure?



Slow, Infiltrate, and Clean Stormwater



What is Green Infrastructure?

An interconnected natural or engineered system that mimics undeveloped hydrologic functions

Capture the first 1.0" of rainfall

- Infiltration
- Evapotranspiration (uptake of water by plants + evaporation)
- Reuse through rainwater harvesting





Why use Green Infrastructure in Atlanta?

Environmental Protection

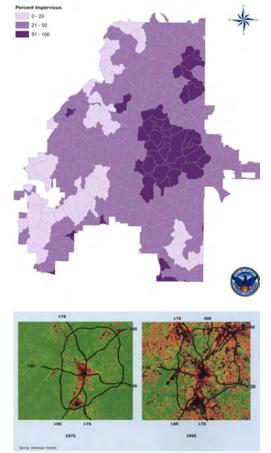
- Improves water quality
- Supports Mayor Bottoms' sustainability initiatives

Compliance

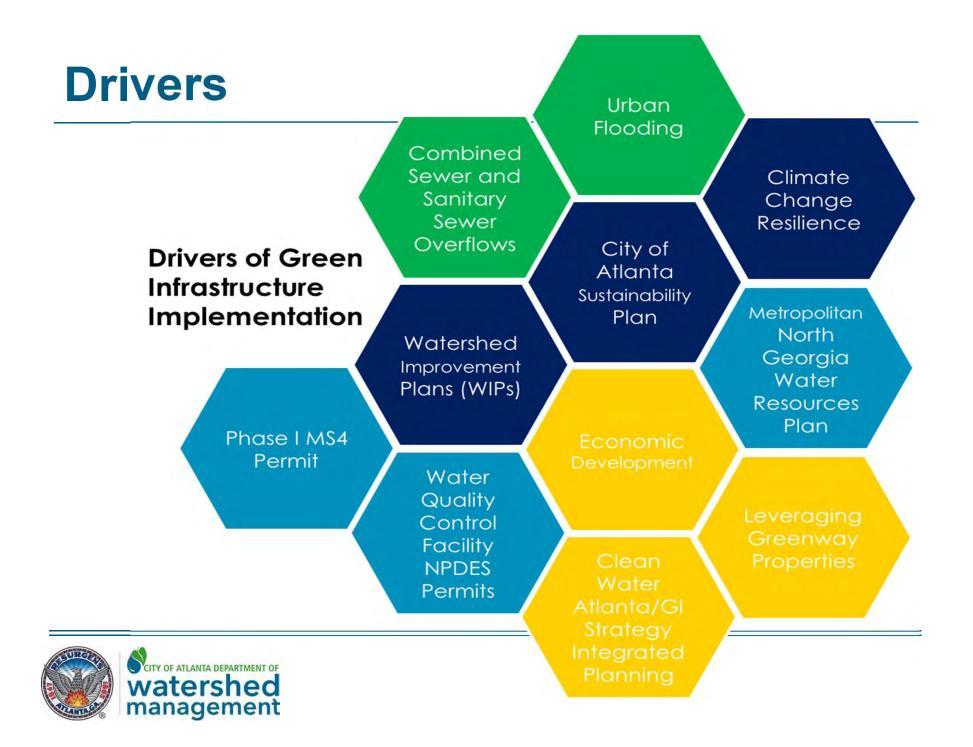
- Complies with NPDES permit Removing Barriers
- Prepares the City for potential changes in federal stormwater rules

Community

- Addresses drainage issues in redeveloping historic neighborhoods
- Maximizes infrastructure investments by further reducing combined sewer overflows and flooding







Amended Stormwater Ordinance

Added Green Infrastructure requirement for new and redevelopment projects

Process for success

- Technical Advisory Committee
- Robust stakeholder involvement
- 'Give and take' approach
- Outreach, education, and technical guidance documents



Unanimous Council approval in February 2013



What makes Atlanta unique?

Requires Green Infrastructure on single family infill and commercial development/redevelopment

- 1.0" Runoff Reduction Volume (RR_v)
- Mandatory versus voluntary*
- No direct financial incentives
- Low threshold for compliance



* Allows for fallback to 1.2" Water Quality (80% TSS reduction) upon showing 1.0" RR_v is not possible on the given site – written rationale and separate approval required




Who has to do what?

Single family development (RR_v only)

- New or infill home construction
- Large additions (>1,000 ft²)





Who has to do what?

Single family development (RR_v only)

- New or infill home construction
- Large additions (>1,000 ft²)

Small commercial category (RRv only)

• 500 - 5,000 ft² added or replaced impervious surface

Commercial adding >5,000 ft²

- Full blown stormwater management plan and hydro study
- Rate Reduction up to 25-year storm
- 100-yr no increase in peak discharge rate

All Commercial projects

• Infiltration tests, pre-submittal meeting, and site-specific O&M plan



The Pioneer Projects



Green Roof - Atlanta City Hall



Cistern & Green Roof - Southface



Bioretention - Adair Park



Bioretention - 14th St DWM office



Wet pond, wetlands bench, sewer capacity relief, urban reforestation -Historic Fourth Ward



Bioswale - Klaus Building - GT campus



Recent Installs



Porous Concrete - Delia's Chicken Sausage Stand



Bioswale - Edgewood Townhomes



Permeable Pavers - Urban Market on Howell Mill



Bioretention - Whitehall Terrace ROW



Permeable Pavers - 6th and Juniper



Permeable Pavers - Lakemoore Townhomes



Stormwater Management Manual



Initially Adopted the Coastal Stormwater Supplement

- Provides design criteria and 'credit' system for green infrastructure
- Dependent on soil type

Includes Green Infrastructure / Runoff Reduction practices

 Does not address SFR or Small Commercial projects




Simplified Design Approach

Green Infrastructure for Single Family Residences



CITY OF ATLANTA STORMWATER GUIDELINES







SFR Manual

Green Infrastructure for Single Family Residences



CITY OF ATLANTA STORMWATER GUIDELINES




GI for Single Family Residences

- Provides a list of acceptable practices
- Reduces the need for complicated calculations
- Provides tear-off details and construction specification for each practice
- Simplifies the review and approval process

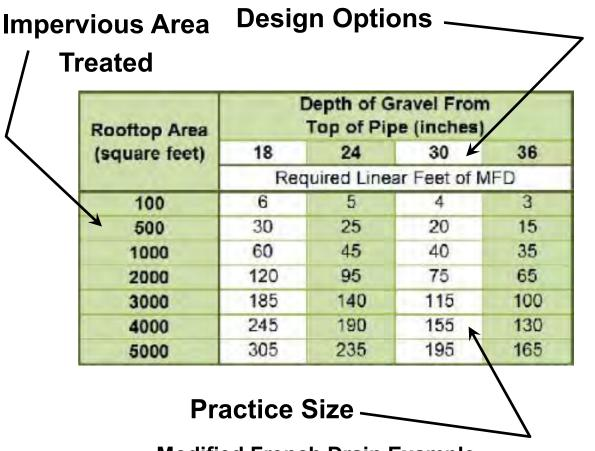


General Info & Tear-off Details





Easy-to-Use Sizing Tables



Sizing Charts

- Options within practical range
- Accommodate actual rainfall and runoff data
- Allows for median infiltration duration
- Assumes 0.25-0.50 in/hr infiltration rate





Small Commercial Manual

Green Infrastructure

Stormwater Management Practices for Small Commercial Development

CITY OF ATLANTA STORMWATER GUIDELINES



GI for Small Commercial

- For projects that add/replace between 500 and 5,000 ft² of impervious surface
- Catered to small urban redevelopment and addition projects
- Supplement to CSS and Blue Book
- Provides clarification to specific issues



Sizing Charts for each Practice

				Bioret	ention		TENTIC e Stora			(cubic t	feet)						
Bioretention Typical Dimensions (feet)	5×10	5×15	5×20	5×30	10×10	10×15	10×20	10x30	10×40	10×50	10×60	10×70	10×80	20x20	20x30	20x40	30x30
surface area (square feet)	50	75	100	150	100	150	200	300	400	500	600	700	800	400	600	800	900
Surface Storage at 6" Depth (cubic feet)	25	38	50	75	50	75	100	150	200	250	300	350	400	200	300	400	450
Surface Storage at 9" Depth (cubic feet)	38	ictice 1 56	75	113	75	113	150	225	300	375	450	525	600	300	450	600	675
Surface Storage at 12" Depth (cubic feet)	50	75	100	150	100	150	200	300	400	500	600	700	800	400	600	800	900

		Bio	oretent	ion Soi		ge Vol	umes f	ON TAE or all li dit by V	nfiltrat		tes (cu	bic fee	t)				
Bioretention Typical Dimensions (feet)	5×10	5×15	5×20	5x30	10×10	10×15	10×20	10x30	10×40	10×50	10x60	10×70	10×80	20x20	20x30	20x40	30x30
surface area (square feet)	50	75	100	150	100	150	200	300	400	500	600	700	800	400	600	800	900
Soil Storage at 18" Depth (cubic feet)	24	36	48	72	48	72 (96	144	192	240	288	336	384	192	288	384	432
Soil Storage at 24" Depth (cubic feet)	GI Pra	actice 1	-64	96	64	96	128	192	256	320	384	448	512	256	384	512	576
Soil Storage at 36" Depth (cubic feet)	48	72	96	144	96	144	192	288	384	480	576	672	768	384	576	768	864
note: table assumes a void	ratio of	0.32															



Example Design

Example Site Information

Size = ½ acre Existing Impervious Surface= 100% Tested Soil Conditions = Infiltration rate 0.15 inch/hour (Type C) Proposed building addition = 1,000 square feet Pre-development pavement area impacted = 7,500 square feet Proposed net impacted impervious change (see Table A-1 and Figure A-2) = 4,700 square feet

Table A-1. Example Site Impervious Surface

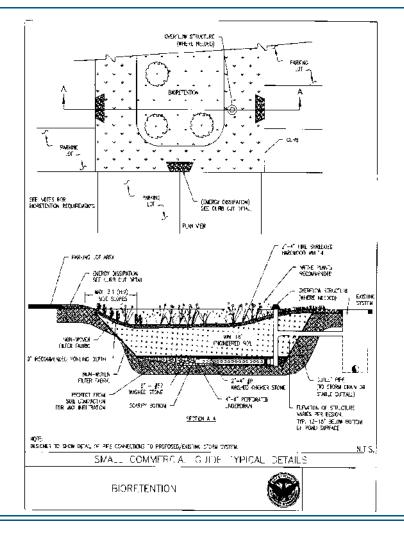
	Site element	Area (square feet)
Α	Building addition	1000
B1	Demolished pavement for island	- (500)
B2	Demolished pavement for island	- (900)
B3	Demolished pavement for green buffer	-(1800)
B4	Demolished pavement for green buffer	- (600)
С	Replaced Pavement	3,700
	Impacted Impervious Surface	4,700



(Note: This manual applies because the net impacted impervious area is less than 5,000 square feet.)

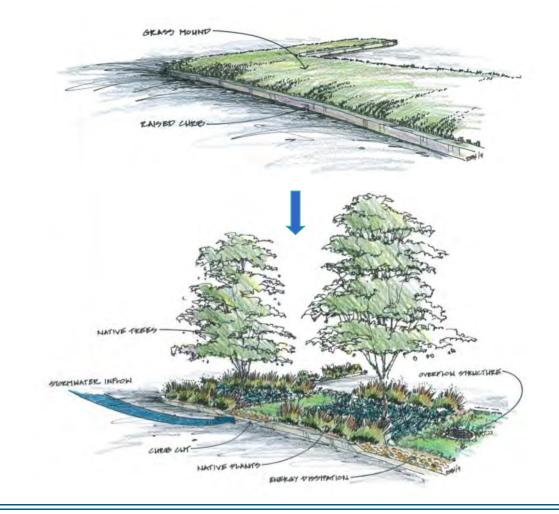


Typical Details



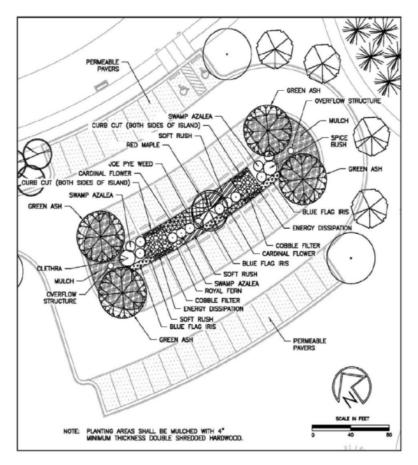


Retrofit examples: Landscape Islands





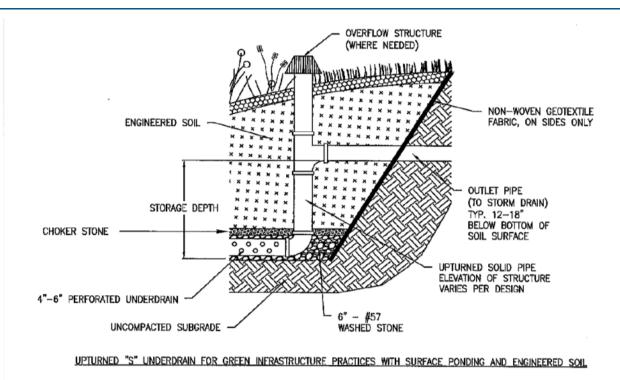
Example Landscape Plans



EXAMPLE #1: PARKING ISLAND BIORETENTION PLANTING



Innovative designs included



Upturned "S" Underdrain

 Creates saturated zone, aids in denitrification, additional infiltration in poor draining soils

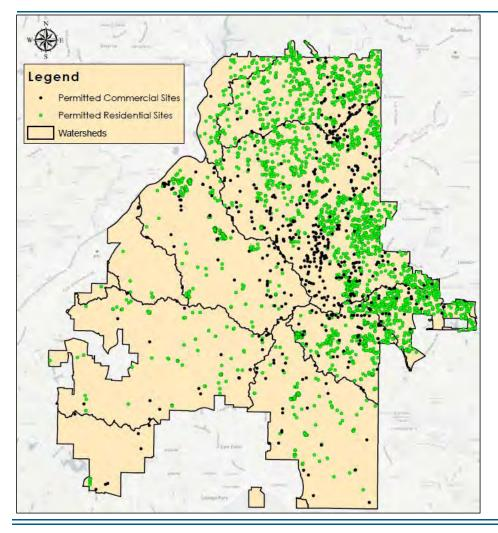


Maintenance Checklists

Inspector:			1	
Date:	Time:			
Weather: Rainfall over previous 2-3 days?				
Bioretention Location:				
ark items in the table below using the following key: X Nords minimistic attention - Not Applicable - Obay - Clarification Required ioretention Components:				
Items Inspected	Checked	Maintenance Needed	Inspection Frequency	
DEBRIS CLEANOUT	YN	Y N		
Bioretention and contributing areas clean of debris.			Monthly	
No dumping of yard wastes into bioretention.			Monthly	
Litter (trash, debris, etc.) have been removed.		1	Monthly	
VEGETATION				
No evidence of erosion			Monthly	
is plant composition utill according to approved plans?			Monthly	
No placement/growth of inappropriate plants.			Monthly	OVERALL CONDITION OF FACILITY:
DEWATERING AND SEDIMENTATION				In accordance with approved design plans? Y / N In accordance with As Built plans? Y / N
Bioretention dewaters between storms.				Dimension on as built
No evidence of standing water.	-		After Major Storms	
No evidence of surface clogging.			atorna	Field Verified Dimension.
OUTLETS/OVERFLOW SPILLWAY				Maintenance required as detailed above? Y / N Compliance with any other required conditions? Y / N
Good condition, no need for repair.			Annually and	and the second
No evidence of erosion.			After Major	Comments.
No evidence of any blockages.			Storms	Dates by which maintenance must be completed/
INTEGRITY OF BIORETENTION				Dates by which outstanding information is required: / /
Bioretention has not been blocked or filled inappropriately.		Sec. 2.	Annually	
Mulch layer is still in place (depth of at least 2*).			Annually	Inspector's signature
Noxious plants or weeds removed	1	the second second	Annually	Engineer/Agent's signature
				Engineer/Agent's name printed



Tracking Green Infrastructure with GIS



Permitted Sites Since Feb 2013


- 600+ Commercial
- 2,900+ Single Family Residential

GIS attributes contain:

- Owner
- Date of completion
- Copy of I&M agreement
- Inspections information
- Green infrastructure BMPs
- Detention BMPs
- Runoff Reduction Volumes



Updated MS4 Permits



Most Recent MS4 Permits

- Georgia DOT
- Phase I Medium
- Phase II

Includes Requirement to Adopt Runoff Reduction / Green Infrastructure Practices

- 3 year transition period
- Atlanta staff participated in both Blue Book update and proposed amendments to MS4 permits



Green Infrastructure can compete for space


Creativity with site layout

 Upfront coordination between Civil, LA, and Architect

Dual purpose practices:

- permeable pavement
- landscape islands → bioretention
- green roof
- underground detention/infiltration systems

Able to meet tree planting and runoff reduction requirements with one practice





Infiltration Practices in Atlanta

Soils analysis required for all commercial sites

Infiltration rates, high water table, bedrock, contaminated soils

Compaction of Silt and Clay soils

- Loosening compacted soils on redevelopment sites
- Prevent compaction during construction
- Innovative designs (upturned underdrain) to encourage surface drainage and promote infiltration in clay soils

Erosion control

- Phasing installation to prevent sedimentation issues
- Installation of appropriate BMPs



Erosion Control and Phasing





Green Infrastructure Task Force

City staff plus partners

- Watershed, Public Works, Parks & Recreation, Mayor's Office of Resilience, Planning and Community Development, Aviation
- Atlanta Beltline, The Conservation Fund, American Rivers, Invest Atlanta, Chattahoochee Riverkeeper, Trees Atlanta, etc.

Task Force Origins and Goals

- Began through a Peer Exchange trip (2012) to Philadelphia
- Create 'Best-in-Class' program
- Focus on CIPs and processes
- Recently published Strategic Action Plan






Green Infrastructure Task Force





Strategic Action Plan



Strategic Action Plan Goal

 Through policies, projects, and partnerships, install enough GI to reduce an additional 225 MG runoff volume each year

Actions - Subcommittees

- Project Implementation
- Policy, Funding, & Planning
- Partnering & Outreach
- Data Tracking & Technical Analysis

GREEN INFRASTRUCTURE GOAL:





Question Break?





Historic 4th Ward Neighborhood - 2008






Combined Sewer Capacity Relief - Today








Nature Influenced Design





Aerating Fountain

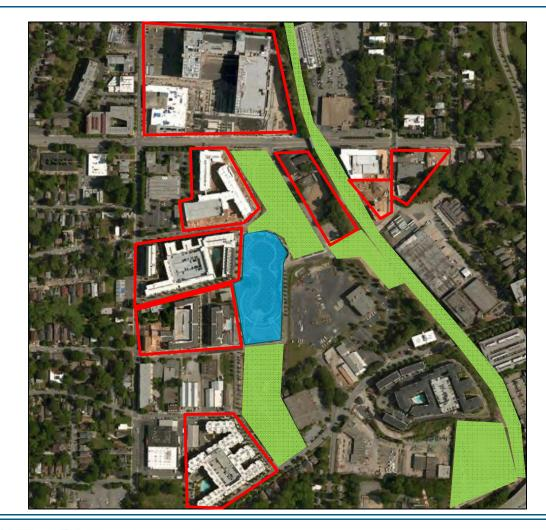




Which would you prefer?



Spurring Economic Development



\$500M in Redevelopment

- Apartments
- Condos
- Ponce City Market



Spurring Economic Development






April 16, 2017 – 4" rain event






Three days later...






April 16, 2017 – 4" rain event





Three days later...





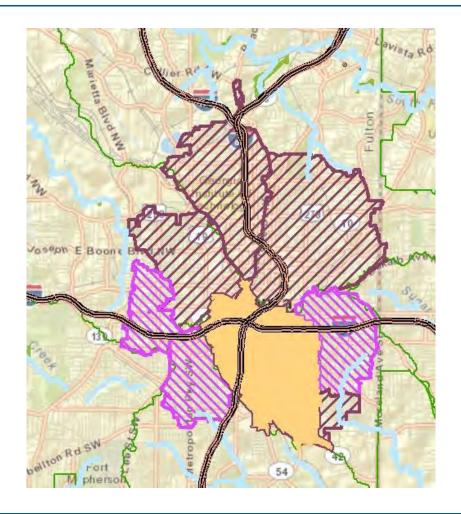
Southeast Atlanta Green Infrastructure Initiative

Combined Sewer Capacity Relief





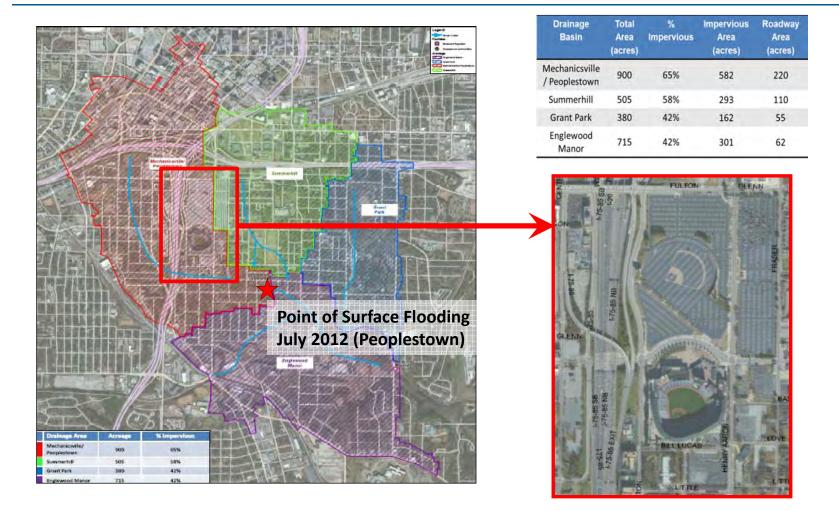
Custer CSO Basin Location



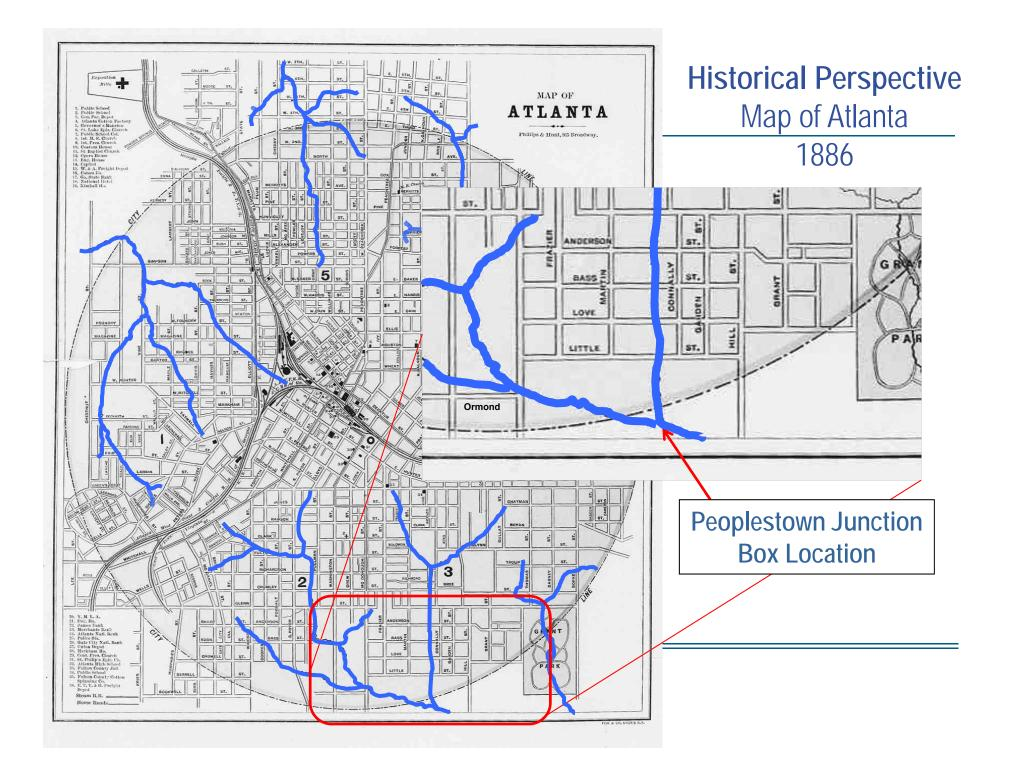
- Heart of Atlanta
- Highly impervious
- Piped Streams
- Repeated Flooding



Contributing Conditions







Back to Back Rain Events

Rank	Date	Recurrence Level
1	7/9/2012	10-25 year
2	8/31/2006	5-10 year
3	7/11/2012	2-5 year
4	9/29/2009	2-5 year
5	7/3/2012	2-5 year
6	5/5/2003	2-5 year
7	7/20/2011	2 year
8	8/20/2000	2 year
9	6/3/2001	2 year
10	8/28/2009	2 year



Peoplestown Flooding







Community Engagement













Phase 1 Projects- Completed

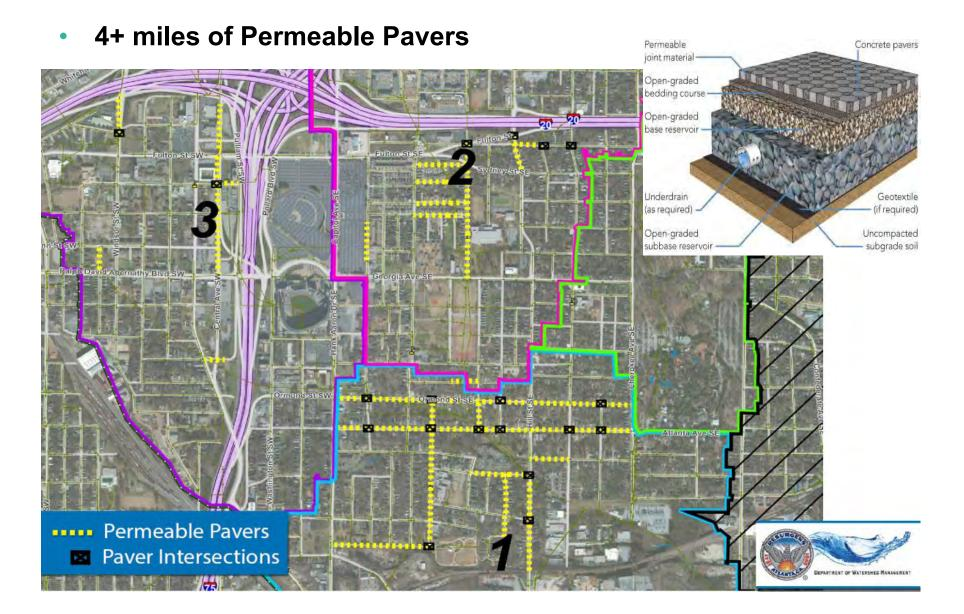




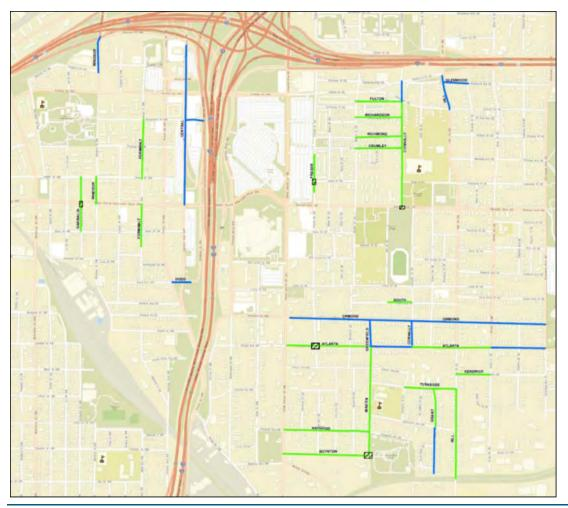
Phase 2: Gray Solution



Phase 2: Permeable Roadways



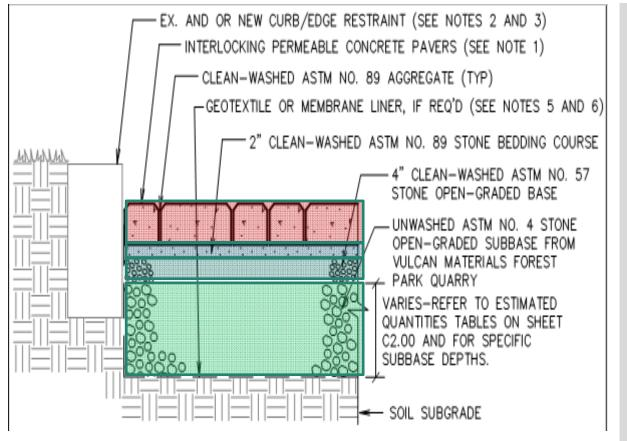
Updated Map







Permeable Paver System

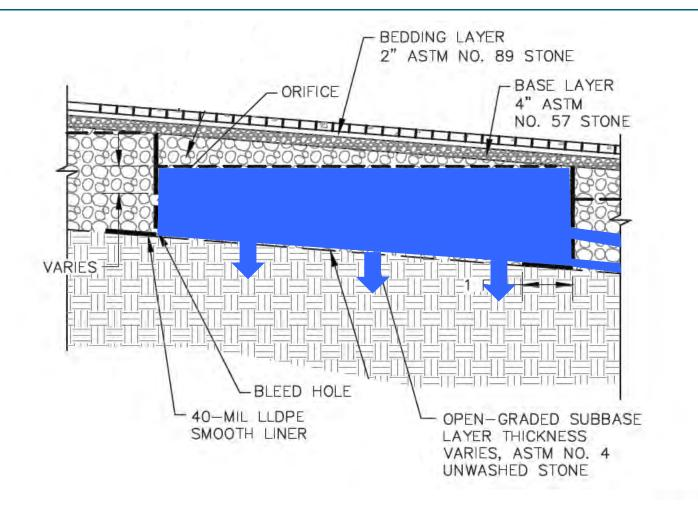


The paver system is made up of the following components:

- #4 Stone
- #57 Stone
- #89 Stone
- LLDPE 40 Mil Liner
- Permeable
 Pavers



Unique Design Considerations






Construction Sequence

• Excavation, aggregate reservoir, paver installation



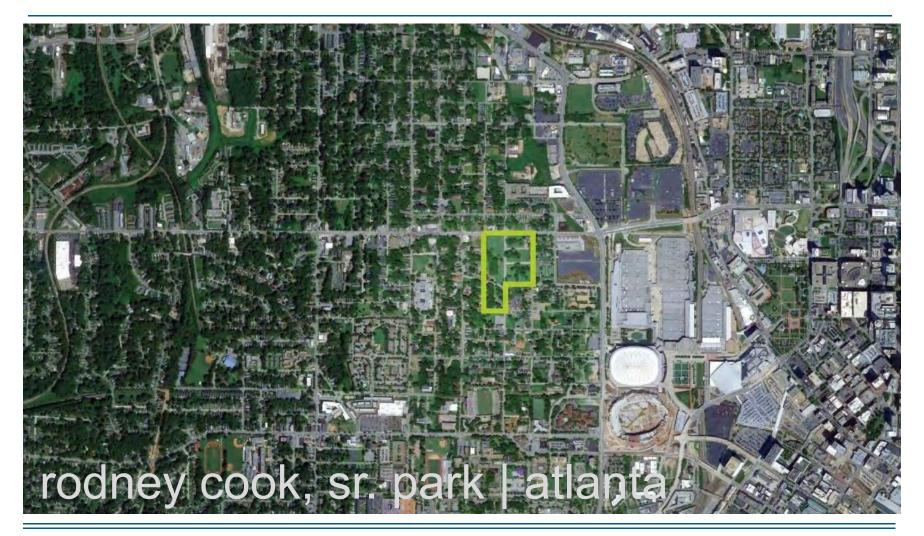


Completed Streets



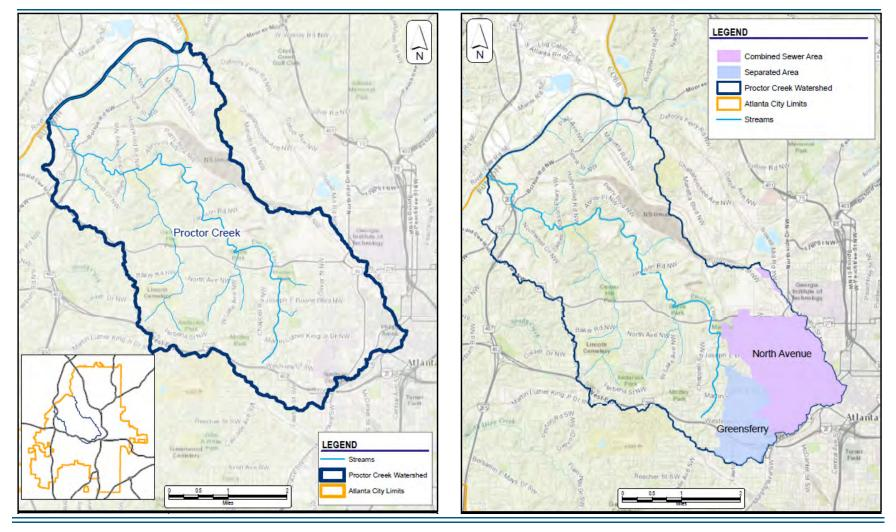


Rodney Cook, Sr. Park in Historic Vine City






Proctor Creek Watershed - UWFP





Basin wide planning efforts





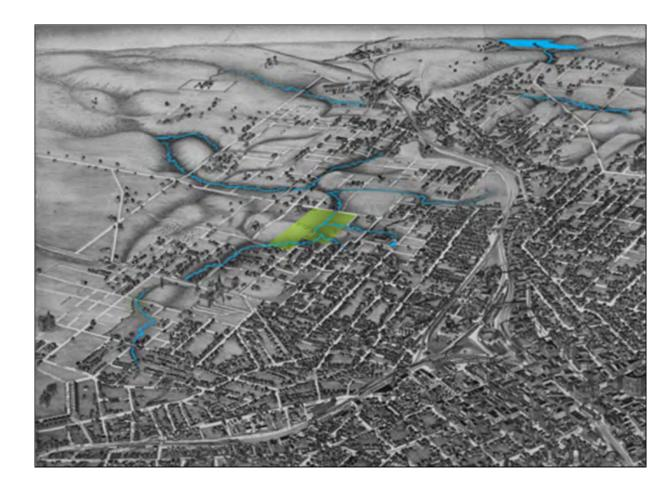
Neighborhoods

English Avenue and Vine City

- Steep decline in population over past 30 yrs
- Highest crime rates (twice the City of Atlanta average)
- Lowest occupancy rates
- Repeated flooding
- Fewest acres of planned greenspace
- 41% of households living below the poverty line (57% of children)
- 20% houses vacant
- 40% foreclosure rate



Upper Proctor Creek Capacity Relief




History

- 2002 storm event caused catastrophic flooding in the Vine City neighborhood
- Over 60 homes were purchased by the City as a result
- Combined sewer basin
- Opportunity for multiple partnerships to resolve flooding concerns and restore community health



Rodney Cook, Sr. Park in Historic Vine City



Courtesy of HDR, Inc.

16 acre site

- Provides 9+ million gallons of capacity relief, preventing localized flooding throughout the community
- Redirects surface runoff away from the combined sewer system
- Innovative stormwater management practices



Rodney Cook, Sr. Park in Historic Vine City

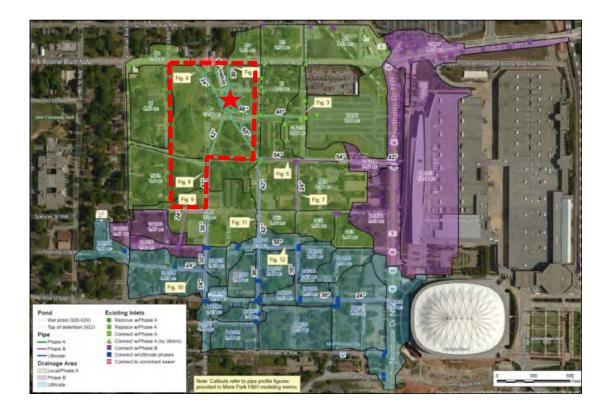


DWM Components of the Project

- 9+ MG stormwater wet pond with littoral shelf and created wetlands
- Green Infrastructure including bioretention, stormwater planters, rainwater harvesting cisterns, and soil restoration
- Rerouted combined sewer trunkline (96")
- Aerating water features
- New sidewalks and roadway improvements
- Separated storm drain pipelines



Rodney Cook, Sr. Park in Historic Vine City



Phased Combined Sewer Separation

- •Phase A (Green) 73 acres drainage
- •Phase B (Purple) 36 acres drainage
- •Phase C (Blue) 41 acres drainage
- •Ultimate Drainage 150 acres

•Eliminates combined sewer spills up to the 100-year storm event



Partnerships

Department of Watershed Management (DWM)

 Pond design and construction, limited combined sewer separation, green infrastructure, soil remediation

Trust for Public Land (TPL)

 Park design and construction in coordination w/ Department of Parks and Recreation and DWM


National Monuments Foundation (NMF)

 Design and construct 16 statues of historical and civil rights leaders throughout the park


Adjacent projects

• Boone Blvd Green Street (DWM), PATH, Boone Park West






















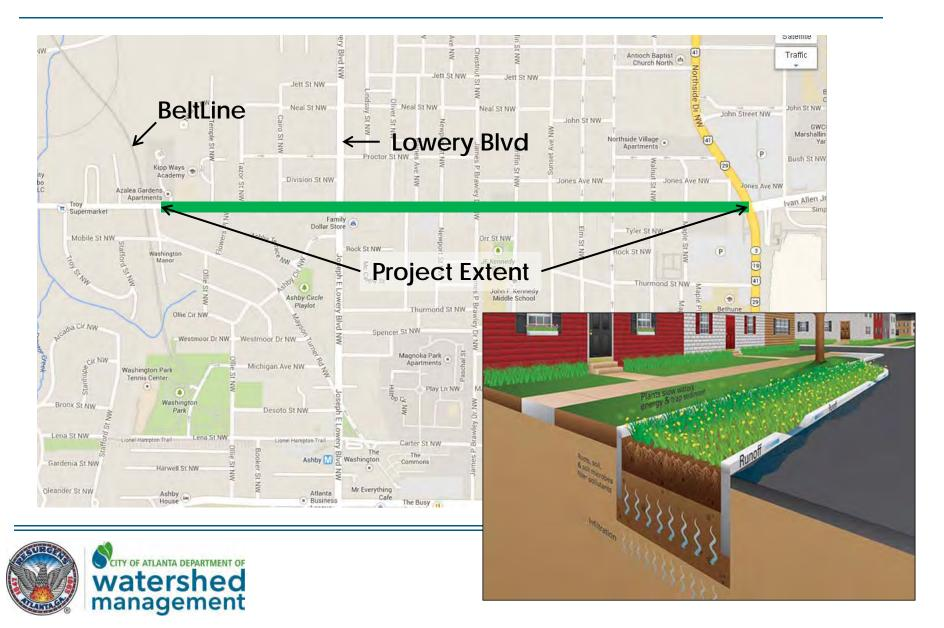


Boone Blvd Green Street





Boone Blvd Green Street



Before and After



Leveraging Funding and Partnerships

- Invest Atlanta \$1M Grant for streetscape improvements
- Renew Atlanta \$1.1M
- EPD 319(h) Grant \$387K
- Total \$8.9M




In Summary...

- Utilizing green infrastructure as a tool to address historic drainage issues and water quality is possible, practical, and can spur economic growth
- Coordinating w/ other City Departments and developing partnerships is vital
- Providing a robust outreach and education program and developing relevant guidance documents aids in transition
- Leading by example is key



Questions?





Cory Rayburn, CPESC, CFM, EIT, Env SP, MSCE Watershed Manager II CRayburn@AtlantaGA.gov